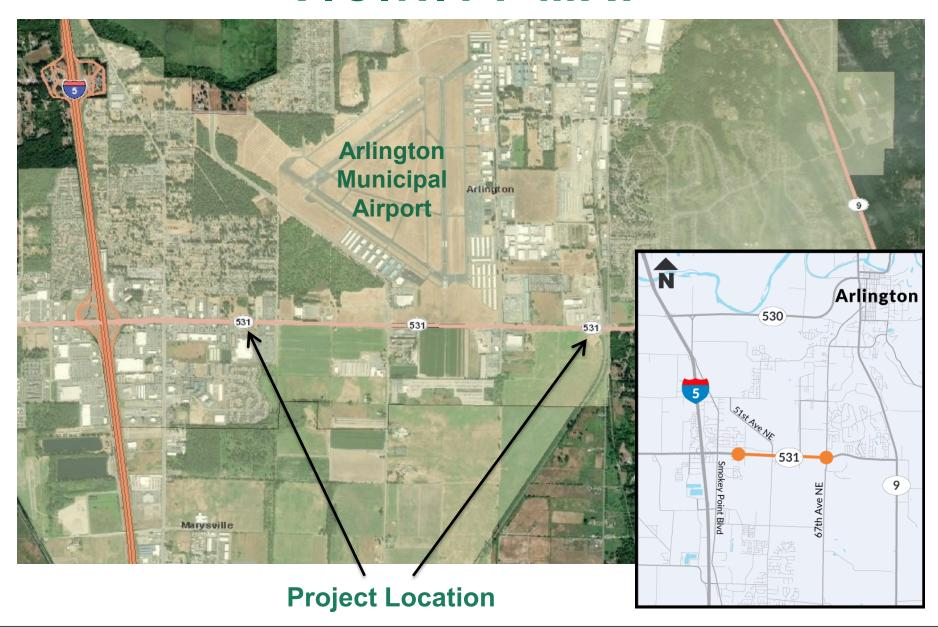


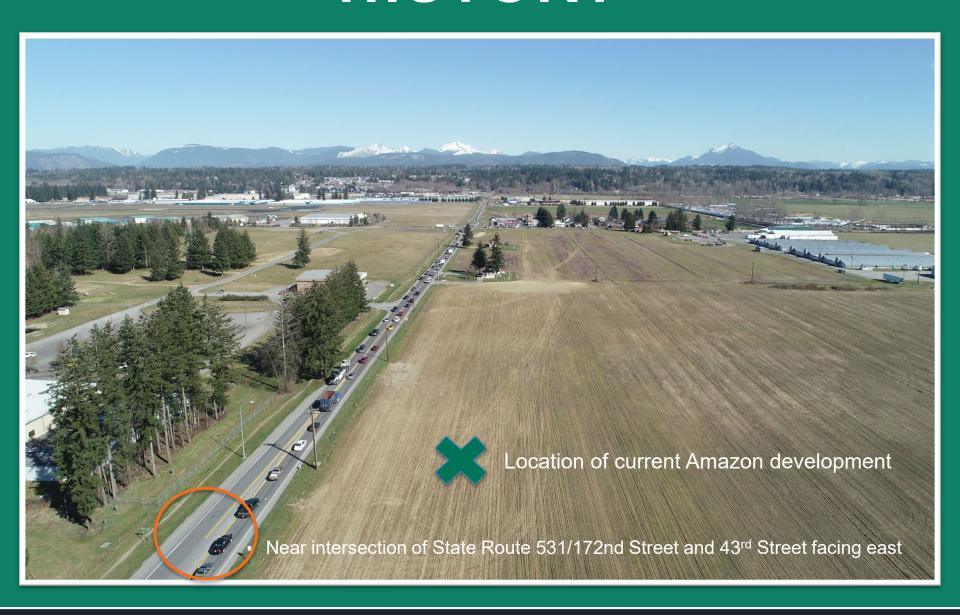
# SR 531 / 43<sup>RD</sup> AVE NE TO 67<sup>TH</sup> AVE NE WIDENING & INTERSECTION IMPROVEMENTS

Chris Damitio, Assistant Regional Administrator Mount Baker Area September 13, 2021

#### **VICINITY MAP**



### HISTORY



#### **PARTNERS**





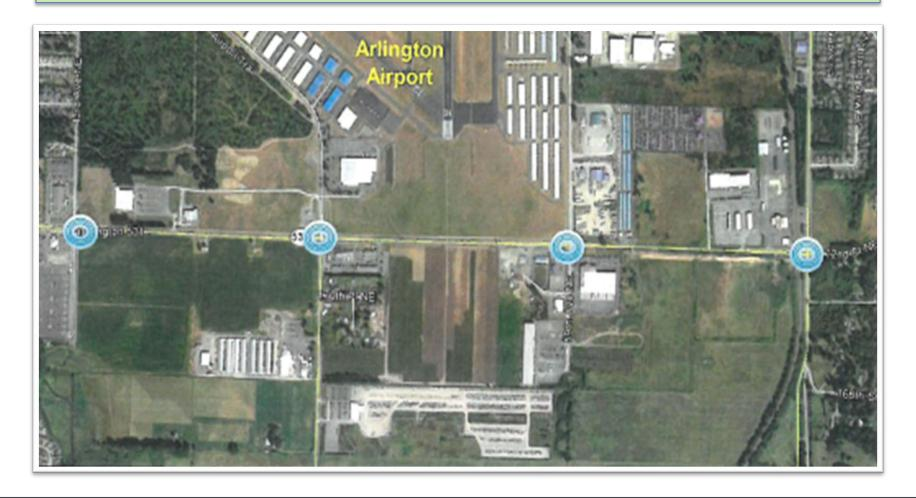








## SR 531 – 43<sup>rd</sup> to 67<sup>th</sup> COST RISK ASSESSMENT



#### CONNECTING WASHINGTON







## FISH PASSAGE





#### WHERE WE ARE





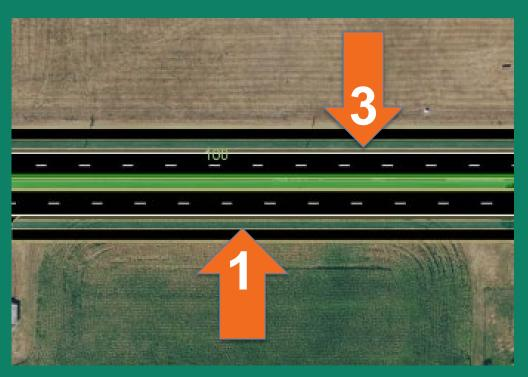




#### **DEVELOPMENT IMPACTS**

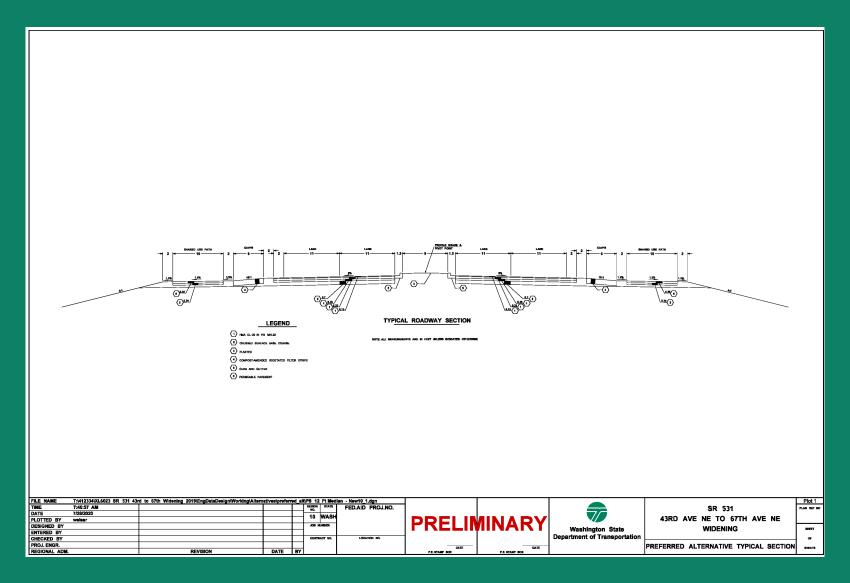


#### **CONSTRUCTION STRATEGY**





#### WHERE ARE WE GOING?



## COST STATUS

#### Financial Data for PIN 153160K

Funding Source	Amount (\$ in thousands)
2003 Gas Tax (Nickel Funding)	\$0
2005 Gas Tax (TPA)	\$0
Pre-Existing Funds (PEF)	\$15
CWA	\$39,300
Total	\$39,315

## **DELIVERY STATUS**

July 2019	Begin design engineering
Early 2022	Start property acquisition process
October 2022	Request for Proposal
Fall Winter 2022-2023	Finalize design, traffic plans and award project to contractor
2023	Project start date

#### **THANK YOU**

Questions?

Chris Damitio damitic@wsdot.wa.gov 360-757-5991